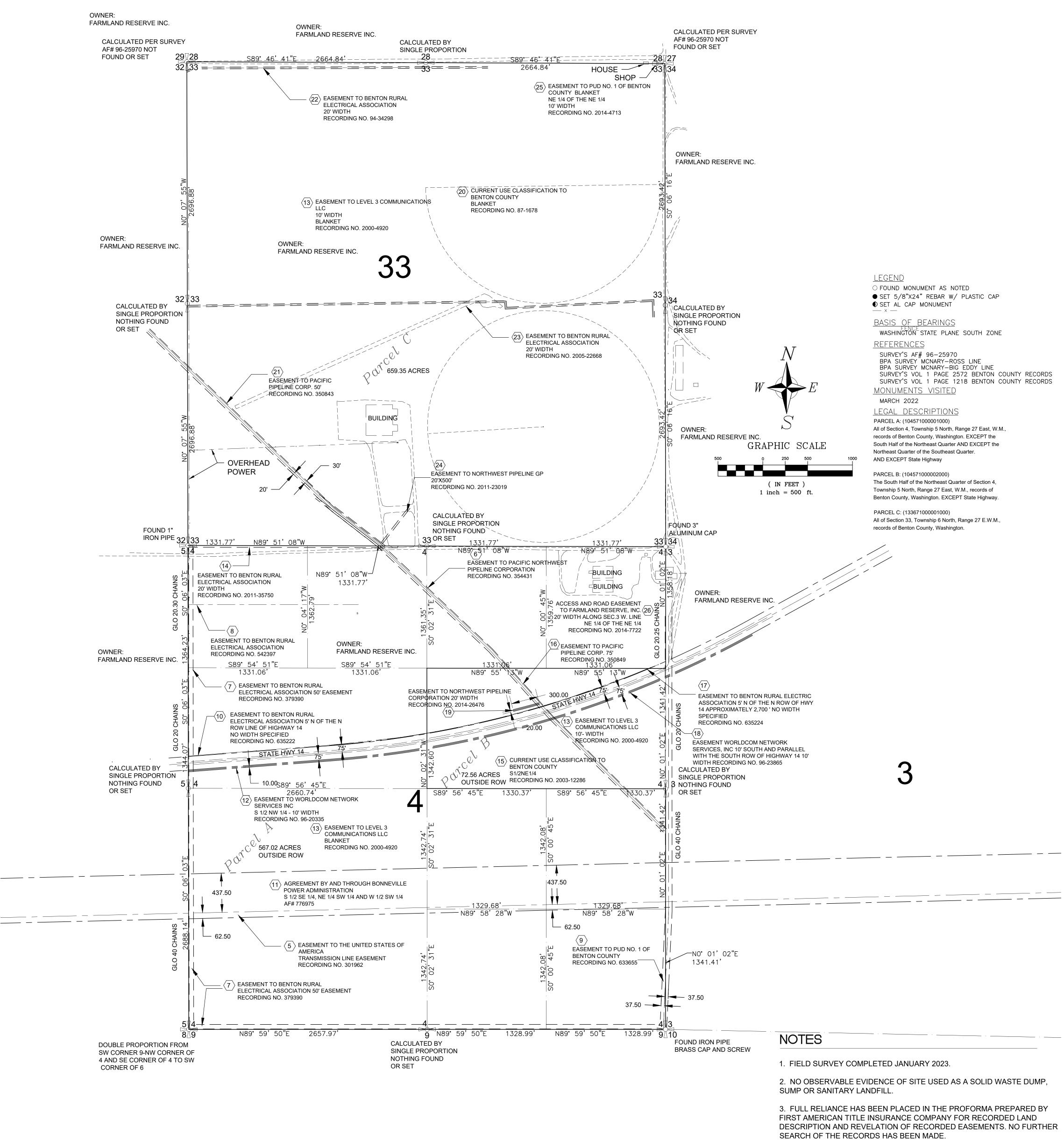
Attachment N: ALTA/ACSM Land Title Survey

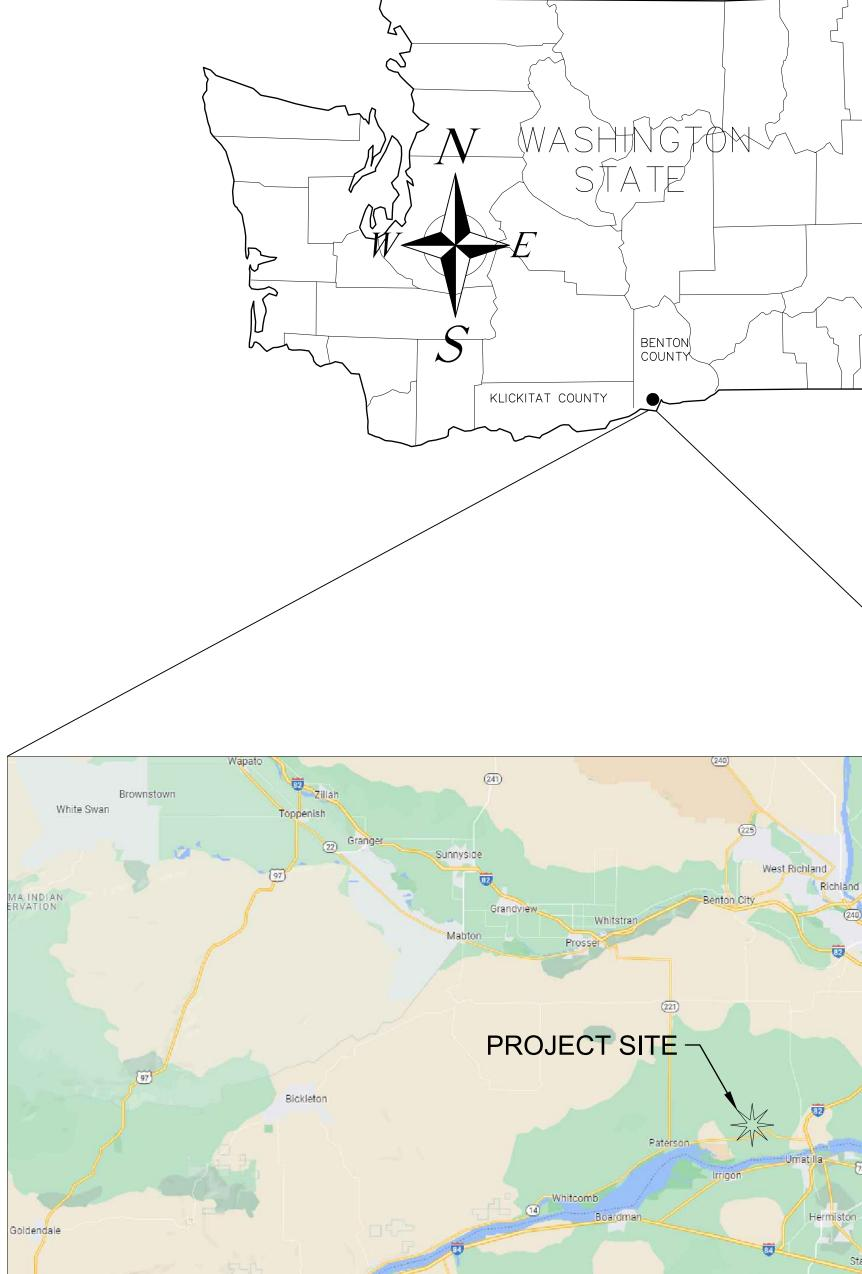


4. ROAD, FENCE, POWER, AND BUILDINGS LOCATED BY AERIAL PHOTOGRAPHY.

5. THE TRACTS OF LAND COMPRISING THE PROJECT SITE SHOWN ION THIS SURVEY ARE THE SAME CORRESPONDING TRACTS DESCRIBED AND COVERED BY THE PROFORMA.

ONE ENERGY WALULA GAP SOLAR PROJECT **ALTA/ACSM LAND TITLE SURVEY**

IN SECTION 33, T.6 N., R. 27 E. SECTIONS 4, T.5 N., R. 27E BENTON COUNTY, WASHINGTON



SURVEYOR'S CERTIFICATION

To ONE ENERGY DEVELOPMENT, LLC, WALLULA GAP SOLAR, LLC AND CHICAGO TITLE INSURANCE **COMPANY:**

This is to certify that this map or plat and the survey on which it is based were made in accordance with the 2021 Minimum Standard Detail Requirements for ALTA/NSPS Land Title Surveys, jointly established and adopted by ALTA and NSPS, and includes Items 1, 3, 4, 5, 6A, 6B, 8, 9, 11, 13, 14, 15,16, 18 and 19 of Table A thereof. The fieldwork was completed on April 2022.

Date of Plat or Map: 2-__-2023

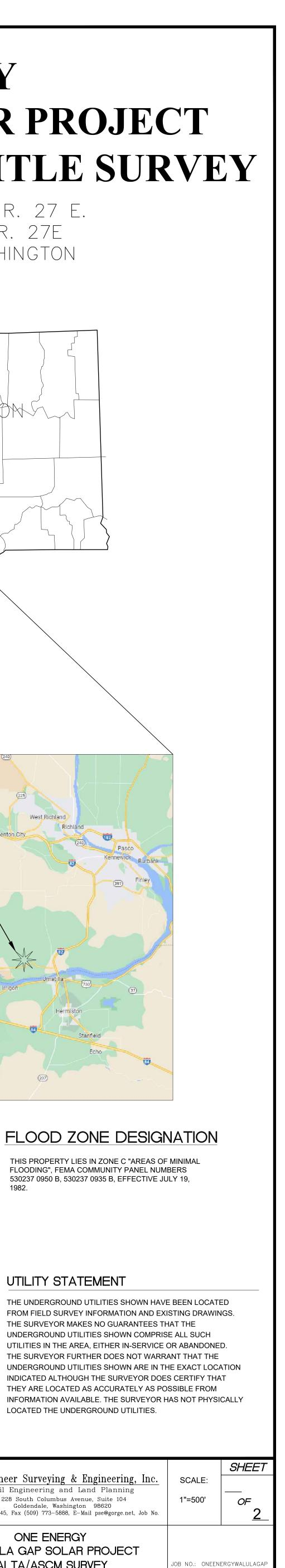
GREG FAHLENKAMP, PLS, #50983

1982

UTILITY STATEMENT

LOCATED THE UNDERGROUND UTILITIES.

		PSE Pioneer Surveying & Eng Civil Engineering and Land 228 South Columbus Avenue, S Goldendale, Washington 98 Phone (509) 773-4945, Fax (509) 773-5888, E-Mail p
1.) 2-8-2023 ISSUED FOR REV	VIEW	ONE ENERGY
DWN: <u>GBF</u>	DATE: <u>05-22</u>	WALULA GAP SOLAR PF
CK'D: <u>GF</u>	DATE: <u>05-22</u>	ALTA/ASCM SURVE



ADD FILE:

1. As to Parcel A: Note: Property taxes for the fiscal year shown below are PAID. For proration purposes the amounts were: Tax Identification No.:104571000001000 Code Area No.:1716 Fiscal Year:2021 Amount:\$4,047.01 Land:\$1,464,270.00 Improvements:\$188,690.00 2. As to Parcel B: Note: Property taxes for the fiscal year shown below are PAID. For proration purposes the amounts were: Tax Identification No.:104571000002000 Code Area No.:1716 Fiscal Year:2021 Amount:\$12.45 Land:\$22,960.00 Improvements:\$0.00 3. As to Parcel C: Note: Property taxes for the fiscal year shown below are PAID. For proration purposes the amounts were: Tax Identification No.:133671000001000 Code Area No.:1716 Fiscal Year:2021 Amount:\$27,316.84 Land:\$2,448,680.00 Improvements:\$2,156,710.00 4. As to Parcel A: Terms, covenants and conditions contained in application for Current Use Classification, entered into pursuant to RCW 84.34 (including potential liability for future applicable taxes, special benefit assessments levied by local governments, penalties and interest upon breach of, or withdrawal from, said classification); notice of approval being disclosed by Benton County Tax Rolls: Classification: Farm and agricultural 5. As to Parcel A: Easement(s) for the purpose(s) shown below and rights incidental thereto, as granted in a document: Granted to: United States of America Purpose: Transmission Line Easement Recording Date: January 22, 1953 Recording No.:301962 6. As to Parcel A: Easement(s) for the purpose(s) shown below and rights incidental thereto, as granted in a document: Granted to: Pacific Northwest Pipeline Corporation Purpose: Right of Way Contract Recording Date:March 19, 1956 Recording No.:354431 7. As to Parcel A: Easement(s) for the purpose(s) shown below and rights incidental thereto, as granted in a document: Granted to: Benton Rural Electrical Association Purpose: Electric Distribution Lines Recording Date: October 1, 1957 Recording No.: 379390 8. As to Parcel A: Easement(s) for the purpose(s) shown below and rights incidental thereto, as granted in a document: Granted to: Benton Rural Electrical Association Purpose: Electric Distribution Lines Recording Date: May 27, 1965 Recording No.: 542397 9. As to Parcel A: Easement(s) for the purpose(s) shown below and rights incidental thereto, as granted in a document: Granted to: Public Utility District No. 1 of Benton County Purpose: Electric Distribution Lines Recording Date: April 26, 1972 Recording No.: 633655 10. As to Parcel A: Easement(s) for the purpose(s) shown below and rights incidental thereto, as granted in a document: Granted to: Benton Rural Electrical Association Purpose: Electric Distribution Lines Recording Date: May 31, 1972 Recording No.: 635222 11. As to Parcel A: Terms and Conditions of Agreement entered into by the United States of America, Department of Energy, acting by and through the Bonneville Power Administration and Columbia River Farms Inc., recorded May 30, 1978 under Auditor's File No. 776975. 12. As to Parcel A: Easement(s) for the purpose(s) shown below and rights incidental thereto, as granted in a document: Granted to: Worldcom Network Services Inc. Purpose: Communications Right of Way Easement Recording Date: August 14, 1996 Recording No.: 96-20335 13. As to Parcel A, B, C: Easement(s) for the purpose(s) shown below and rights incidental thereto, as granted in a document: Granted to: Level 3 Communications LLC Purpose: Option and Easement Agreement Recording Date: March 1, 2000 Recording No.:2000-4920 14. As to Parcel A: Easement(s) for the purpose(s) shown below and rights incidental thereto, as granted in a document: Granted to: Benton Rural Electrical Association Purpose: Right of Way Easement Recording Date: December 16, 2011 Recording No.: 2011-35750 15. As to Parcel B: Terms, covenants and conditions contained in application for Current Use Classification, entered into pursuant to RCW 84.34 (including potential liability for future applicable taxes, special benefit assessments levied by local governments, penalties and interest upon breach of, or withdrawal from, said classification); notice of approval being recorded, under Auditor's File No. 2003-12286: Classification: Farm and agricultural 16. As to Parcel B: Easement(s) for the purpose(s) shown below and rights incidental thereto, as granted in a document: Granted to: Pacific Northwest Pipeline Corporation Purpose: Right of Way Contract Recording Date: December 29, 1955 Recording No.: 350849 17. As to Parcel B: Easement(s) for the purpose(s) shown below and rights incidental thereto, as granted in a document: Granted to: Benton Rural Electrical Association Purpose: Electric Distribution Lines Recording Date: May 31, 1972 Recording No.: 635224 18. As to Parcel B: Easement(s) for the purpose(s) shown below and rights incidental thereto, as granted in a document: Granted to: Worldcom Network Services Inc. Purpose: Communications Right of Way Agreement Recording Date: September 25, 1996 Recording No.: 96-23865 19. As to Parcel B: Easement(s) for the purpose(s) shown below and rights incidental thereto, as granted in a document: Granted to: Northwest Pipeline Corporation Purpose: Facility Easement Recording Date: October 20, 2014 Recording No.:2014-26476 20. As to Parcel C: Terms, covenants and conditions contained in application for Current Use Classification, entered into pursuant to RCW 84.34 (including potential liability for future applicable taxes, special benefit assessments levied by local governments, penalties and interest upon breach of, or withdrawal from, said classification); notice of approval being recorded, under Auditor's File No. 87-1678:

Classification: Farm and agricultural

- 21. As to Parcel C: Easement(s) for the purpose(s) shown below and rights incidental thereto, as granted in a document: Granted to: Pacific Northwest Pipeline Corporation Purpose: Right of Way Contract Recording Date: December 29, 1955 Recording No.: 350843 Amendment to Easement recorded Ocotber 9, 1969 under Auditor's File No. 605833. 22. As to Parcel C: Easement(s) for the purpose(s) shown below and rights incidental thereto, as granted in a document: Granted to: Benton Rural Electrical Association Purpose: Electric Line Right of Way Easement Recording Date: October 21, 1994 Recording No.: 94-34298 23. As to Parcel C: Easement(s) for the purpose(s) shown below and rights incidental thereto, as granted in a document: Granted to: Benton Rural Electrical Association Purpose: Electric Line Right of W ay Easement Recording Date: July 11, 2005 Recording No.: 2005-22668 24. As to Parcel C: Easement(s) for the purpose(s) shown below and rights incidental thereto, as granted in a document: Granted to: Northwest Pipeline GP Purpose: Non-Exclusive Facility Easement Recording Date: August 17, 2011 Recording No.: 2011-23019 25. As to Parcel C: Easement(s) for the purpose(s) shown below and rights incidental thereto, as granted in a document:
- As to Parcel C: Perpetual Access Road Easement Agreement and the Terms and Conditions thereof recorded April 4, 2014 under Auditor's File No. 2014-7722.

Granted to: Public Utility District No. 1 of Benton County

Purpose: Electric Distribution Lines Recording Date: February 28, 2014

Recording No.:2014-4713

		PSE Pioneer Surveying & Engineering, Inc. Civil Engineering and Land Planning 228 South Columbus Avenue, Suite 104 Goldendale, Washington 98620 Phone (509) 773-4945, Fax (509) 773-5888, E-Mail pse@gorge.net, Job No.	SCALE: 1"=500'	SHEET
1.) 2-8-2023 ISSUED FOR REV DWN: <u>GBF</u> CK'D: <u>GF</u>	/IEW DATE: <u>05-22</u> DATE: <u>05-22</u>	AVANGRID WALULA GAP SOLAR PROJECT ALTA/ASCM SURVEY	JOB NO.: ONEE CADD FILE:	NERGYWALULAGAF